AKUNA

Glebe Island Berth 8 Compliance Noise Monitoring Report

Prepared for:

Port Authority of New South Wales PO Box 25 MILLERS POINT NSW 2000

SLR

SLR Ref: 610.04309-R87 Version No: -v2.0 February 2021

PREPARED BY

SLR Consulting Australia Pty Ltd ABN 29 001 584 612 Tenancy 202 Submarine School, Sub Base Platypus, 120 High Street North Sydney NSW 2060 Australia

T: +61 2 9427 8100 E: sydney@slrconsulting.com www.slrconsulting.com

BASIS OF REPORT

This report has been prepared by SLR Consulting Australia Pty Ltd (SLR) with all reasonable skill, care and diligence, and taking account of the timescale and resources allocated to it by agreement with Port Authority of New South Wales (the Client). Information reported herein is based on the interpretation of data collected, which has been accepted in good faith as being accurate and valid.

This report is for the exclusive use of the Client. No warranties or guarantees are expressed or should be inferred by any third parties. This report may not be relied upon by other parties without written consent from SLR.

SLR disclaims any responsibility to the Client and others in respect of any matters outside the agreed scope of the work.

DOCUMENT CONTROL

Reference	Date	Prepared	Checked	Authorised
610.04309-R87-v2.0	17 February 2021	Nicholas Vandenberg	Aaron McKenzie	Aaron McKenzie
610.04309-R87-v1.0	3 February 2021	Nicholas Vandenberg	Aaron McKenzie	Aaron McKenzie



CONTENTS

1	INTRODUCTION	4
2	SITE DESCRIPTION	4
2.1	Noise Trigger Levels and Criteria	5
3	MEASUREMENT METHODOLOGY AND INSTRUMENTATION	6
4	RESULTS AND ANALYSIS	7
4.1.1	Modifying Factors	. 8
5	PERFORMANCE ASSESSMENT	9
5.1	Operations	9
6	CONCLUSION	9

DOCUMENT REFERENCES

TABLES

Table 2Noise Survey Instrumentation6Table 3Summary of Measurement Results – 28 January 2021 and 29 January 20217	Table 1	Vessel Trigger Noise Level (external)	. 5
Table 3 Summary of Measurement Results – 28 January 2021 and 29 January 2021	Table 2	Noise Survey Instrumentation	.6
	Table 3	Summary of Measurement Results – 28 January 2021 and 29 January 2021	.7
Table 4 Compliance Assessment	Table 4	Compliance Assessment	.9

FIGURES

Figure 1	Location of berths and nearest receivers to each berth	5
Figure 2	Location 1 – Night-time Spectrum	3

APPENDICES

Appendix A Acoustic Terminology



1 Introduction

SLR Consulting Australia Pty Ltd (SLR Consulting) has been commissioned by the Port Authority of New South Wales (Port Authority of NSW) to conduct monitoring of noise emissions during the unloading of the "Akuna" (a bulk cargo vessel) at Glebe Island Berth 8 (GI-8), as required by the Glebe Island and White Bay Port Noise Policy, *Port Authority of NSW (2020)* which came into effect in January 2021.

Noise measurements have been conducted whilst the ship was berthed at GI-8 and unloading using the onboard blowers at one location considered representative of the potentially most exposed residential receiver adjacent to Batty Street during the daytime period and night-time period as required by the Port Noise Policy. In addition to this location, an additional measurement was undertaken adjacent the nearest residential receiver on the corner of Buchannan Street.

The measurements were conducted during the daytime between 10:25 and 12:06 on Thursday 28 January 2021 and during the night-time between 00:05 and 01:55 on the morning of Friday 29 January 2021.

2 Site description

The Glebe Island Port facility is located north of Anzac Bridge between Johnsons Bay and White Bay on Glebe Island. The facility occupies approximately 40 hectares of waterfront land and forms a crescent around Glebe Island, with a water frontage of about 1,400 m in length.

The facility layout comprises the following main elements:

- Two berths on the eastern side of Glebe Island designated GI-1 and GI-2, and two berths on the western side designated GI-7 and GI-8;
- Concrete/asphalt area previously used for vehicle storage; and
- Internal roads continuing from Sommerville Road providing truck access to the storage areas of Berths 1 to 2.
- The adjacent White Bay facility to the west of Glebe Island consists of 5 berths on the northern side of White Bay.

Berth 8 is located towards the western end Glebe Island, as shown in Figure 1.

Figure 1 also identifies the nearest receiver locations for each berth as identified in Appendix H – Noise Standard, which forms part of the Port Noise Policy and the measurement locations used.

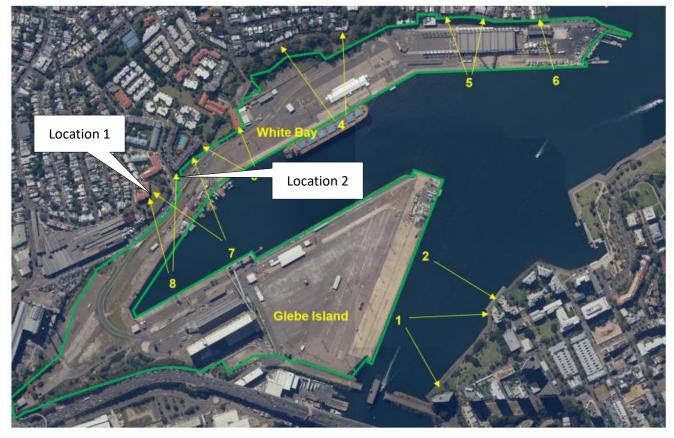


Figure 1 Location of berths and nearest receivers to each berth

Note: Figure referenced from Appendix H of the Port Noise Policy

2.1 Noise Trigger Levels and Criteria

The noise trigger levels applicable at the worst affected sensitive receiver as outlined in the Port Noise Policy is reproduced in **Table 1**.

Table 1 Vessel Trigger Noise Level (external)

Environmental trigger applied to vessels at berth	Assessment Location	Day LAeq(15hour) ¹ (7am to 10pm)	Night LAeq(1hour) (10pm to 7am)	Night LAmax (10pm to 7am)
Glebe Island 1 and 2	All sensitive receivers near	60 dBA	55 dBA	65 dBA
Glebe Island 7 and 8	the port	60 dBA	55 dBA	65 dBA
White Bay 3		60 dBA	55 dBA	65 dBA
White Bay 4 (non-cruise)		60 dBA	55 dBA	65 dBA

Note 1: This includes a 5dBA allowance in the short term for vessels that cannot meet the night time vessel trigger noise level without restrictions to unloading speeds. The 24/7 goal is the median unloading noise level for vessels which is applied as the night time vessel trigger noise level



3 Measurement Methodology and Instrumentation

In accordance with the Port Noise Policy, compliance with the Noise Trigger Levels is required at all sensitive receivers to the port. The nearest receivers to each berth have been identified and measurements have been subsequently undertaken at the closest receiver to assess compliance as identified in the Port Noise Policy and shown in **Figure 1**. The noise measurements were undertaken during unloading operations that consisted of blowers as well as auxiliary engines and associated ventilation systems.

Furthermore, the noise monitoring is required to be undertaken over a period of sufficient duration to ensure representative results from all activities and combinations of activities that would be expected to occur and to satisfy the LAeq(period) trigger level.

During attended noise monitoring ship noise emissions were observed to fluctuate particularly during the nighttime period, however the overall average noise levels (LAeq) from 15 minute measurements were generally consistent during the day time and night time periods and as such four 15minute measurements were undertaken during the daytime and three measurements undertaken during the night-time to confirm receiver noise levels at Location 1.

All acoustic instrumentation employed throughout the monitoring programme has been designed to comply with the requirements of AS IEC 61672.1 – 2013 *Electroacoustics—Sound level meters - Specifications* and carries current National Association of Testing Authorities (NATA) or manufacturer calibration certificates. Instrument calibration was checked before and after each measurement survey, with the variation in calibrated levels not exceeding \pm 0.5 dBA.

Noise measurements and assessments in this report have been prepared in accordance with Australian Standard AS 1055-2018 "Acoustics - *Description and Measurement of Environmental Noise*" and with reference to the Noise Policy for Industry (NPfI).

The survey instrumentation used during the studies is set out in **Table 2**.

Туре	Serial Number	Instrumentation Description
2270	3027586	Brüel & Kjær Modular Precision Sound Level Meter
4189	3232163	Brüel & Kjær 12.5 mm Pre-polarised Condenser Microphone
42AG	279662	GRAS Sound Level Calibrator

Table 2 Noise Survey Instrumentation



4 Results and Analysis

The results of the attended noise measurements are summarised in **Table 3**. The measured noise levels presented include noise from the ship unloading activity as well as ambient noise unrelated to GI-8.

Location	Period/ Weather	Start Time	LAeq	LCeq	LA10	LA90	GI-8 Related LAmax	Comments	
Location 1	Day-time 2-3m/s WSW	10:25 am 28/01/21	58	68	59	56	66	Site related noise events: Ship hum/squeal – 56-	
	Slight rain 20°C	10:55 am 28/01/21	58	69	59	57	60	57 dBA Air release 60 to 66 dBA	
		11:11 am 28/01/21	57	68	59	56	62	Akuna Estimated contribution	
		11:51 am 28/01/21	58	70	60	57	63	LAeq(15hour) 56-57 dBA Other noise events: Birds – 60 to 76 Plane – 60 dBA Construction 60 dBA Truck engine 62 dBA WB activity – 58 to 65 dBA	
Location 1	Location 1 Night-time 0.5m/s at start, increased to 3- 4m/s at 12:50	00:05 pm 29/01/21	60	66	63	56	70	<i>Site related noise events:</i> Tone – 56 to 73	
		increased to 3- 4m/s at 12:50	4m/s at 12:50	00:25 am 29/01/21	60	65	62	56	68
	Slight rain at times after 1am 20°C	00:40 am 29/01/21	60	75	62	56	73	Estimated contribution LAeq(1hour) 60 dBA LAmax 73 dBA Other noise events: Traffic ~ 50ish at times Animal – 61 dBA	
Location 2	Night-time 2-3 m/s E 20°C Slight rain at times	00:05 am 29/01/21	52	66	55	48	60	Site related noise events: Tone and engine noise 50 to 60 dBA Air release up to 60 Engine noise Audible Akuna Estimated contribution LAeq(1hour) 52-53 dBA LAmax 60 dBA Other noise events: -	

Table 3 Summary of Measurement Results – 28 January 2021 and 29 January 2021

Noise levels at location 2 have the potential to be higher at a greater elevation due to shielding effects on the ground level at this location from other buildings at White Bay. Nonetheless it is likely to be less than the noise level measured at Location 1.



4.1.1 Modifying Factors

The Port Noise Policy (Appendix F, Vessel Noise Guideline) makes reference to the NSW Environment Protection Authority NPfI (EPA 2017) for the assessment of annoying characteristics such as tonal noise.

The noise level measured at Location 1 during the night-time had noticeable tones at 1.6kHz, 2kHz and 3.15kHz. As the tones at 1.6kHz and 2kHz are in the adjacent bands, these do not specifically trigger for a penalty in accordance with the NPfI, however the tone at the 3.15kHz band exceeds the bands on either side by 6-7dB and therefore trigger a penalty of +5dB to be applied. A figure showing the spectrum from the first measurement is shown in **Figure 2**.

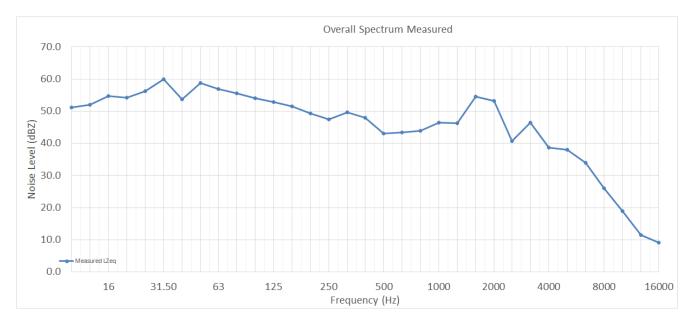


Figure 2 Location 1 – Night-time Spectrum

No modification factors for low frequency as defined in the NPfI were triggered for the measurements undertaken. The third measurement at Location 1 during the night-time period was influenced by wind effects which resulted in an elevated L_{Ceq} not attributed to the ship operations and therefore does not trigger a penalty for low frequency noise.

The average noise levels were observed to be generally constant over consecutive measurements, although fluctuations in the loudness of the audible tone were observed throughout each measurement and may be attributed to variations in operation or load of the ship mechanical plant. Fluctuation in loudness were not observed to be attributed to equipment cycling on and off.

Further measurements should be undertaken on the next occasion the ship is unloading at Glebe Island to confirm if a penalty is to be applied for tonality.



5 Performance Assessment

5.1 **Operations**

Results of the operator attended noise measurements compared with the Vessel Noise Trigger Levels are given in **Table 4**.

Table 4Compliance Assessment

Location	Estimated GI-8 Contribution		Vessel Noise	Trigger Levels	Compliance			
	Day LAeq(15hour)	Night LAeq(1hour)	Night LAmax	Day LAeq(15hour)	Night LAeq(1hour)	Night LAmax	Day	Night
Location 1	56-57 dBA	65 dBA ¹	73 dBA	60 dBA	55 dBA	65 dBA	Yes	No
Location 2	-	52-53 dBA	60 dBA	60 dBA	55 dBA	65 dBA	-	Yes

Note 1: Includes 5dB penalty for tonality in accordance with the NPfI as detailed in **Section 4.1.1**.

Table 4 indicates that compliance with the Vessel Noise Trigger Level was achieved at the nearest sensitive receiver location during the daytime period. However, during the night time period noise levels were observed to exceed the Vessel Noise Trigger Level by up to 10dB at Location 1.

6 Conclusion

Noise measurements were carried out whilst the Akuna was undertaking unloading activities at GI-8 during the day-time on the 28 January 2021 and night-time period on the 29 January 2020 after the ship arrived and had commenced unloading operations.

Noise measurements undertaken at Location 1 and Location 2 indicate that compliance with the Vessel Noise Trigger Levels have been achieved including unloading operations, during the daytime and at Location 2 during the night-time.

The measured noise levels exceeded the LAeq trigger levels at Location 1 during the night-time by 10 dB (including a 5dB penalty for tonality as defined in the NSW Noise Policy for Industry) and the LAmax trigger level by 8dB.





Acoustic Terminology

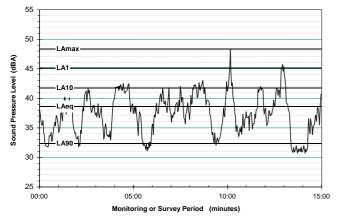


Typical Noise Indices

This Report makes repeated reference to certain noise level descriptors, in particular the LA10, LA90 and LAeq and LAmax noise levels.

- The LA10 is the A-weighted sound pressure level exceeded 10% of a given measurement period and is utilised normally to characterise <u>typical</u> <u>maximum</u> noise levels.
- The LAeq is essentially the <u>average sound level</u>. It is defined as the steady sound level that contains the same amount of acoustical energy as a given time-varying sound over the same measurement period. The LAeq(period) is the measurement parameter used to describe the average sound level over the period. For daytime the period is 7 am to 6 pm, for evening 6 pm to 10 pm, and for night-time 10 pm to 7 am.
- The LA90 noise level is the A-weighted sound pressure level exceeded 90% of a given measurement period and is representative of the <u>average minimum background</u> sound level (in the absence of the source under consideration), or simply the "background" level.
- The LAmax is simply the <u>maximum noise level</u> and is often represented by the LA1(1min), being the level exceeded 1% of 1 minute, ie the noise level exceeded for 0.6 of a second.

Graphical Display of Typical Noise Indices



Typical Noise Levels

The following table presents examples of typical noise levels.

Typical Noise Levels

Sound Pressure Level (dBA)	Typical Source	Subjective Evaluation
130 120 110	Threshold of pain Heavy rock concert Grinding on steel	Intolerable Extremely noisy
100 90	Loud car horn at 3 m Construction site with pneumatic hammering	Very noisy
80 70	Kerb side of busy street Loud radio or television	Loud
60 50	Department store General Office	Moderate to Quiet
40 30	Inside private office Inside bedroom	Quiet to Very quiet
20	Unoccupied recording studio	Almost silent

A-Weighting or dBA Noise Levels

The overall level of a sound is usually expressed in terms of dBA, which is measured using the "Aweighting" filter incorporated in sound level meters. These filters have a frequency response corresponding approximately to that of human hearing. People's hearing is most sensitive to sounds at mid frequencies (500 Hz to 4000 Hz), and less sensitive at lower and higher frequencies. Thus, the level of a sound in dBA is a good measure of the "loudness" of that sound. Different sources having the same dBA level generally sound about equally as loud, although the perceived loudness can also be affected by the character of the sound (eg the loudness of human speech and a distant motorbike may be perceived differently, although they are of the same dBA level).

Sensitivity of People to Noise Level Changes

A change of up to 3 dBA in the level of a sound is difficult for most people to detect, whilst a 3 dBA to 5 dBA change corresponds to a small but noticeable change in loudness. A 10 dBA change corresponds to an approximate doubling or halving in loudness.



ASIA PACIFIC OFFICES

BRISBANE

Level 2, 15 Astor Terrace Spring Hill QLD 4000 Australia T: +61 7 3858 4800 F: +61 7 3858 4801

MACKAY

21 River Street Mackay QLD 4740 Australia T: +61 7 3181 3300

PERTH

Ground Floor, 503 Murray Street Perth WA 6000 Australia T: +61 8 9422 5900 F: +61 8 9422 5901

AUCKLAND

Level 4, 12 O'Connell Street Auckland 1010 New Zealand T: 0800 757 695

CANBERRA

GPO 410 Canberra ACT 2600 Australia T: +61 2 6287 0800 F: +61 2 9427 8200

MELBOURNE

Level 11, 176 Wellington Parade East Melbourne VIC 3002 Australia T: +61 3 9249 9400 F: +61 3 9249 9499

SYDNEY

Tenancy 202 Submarine School Sub Base Platypus 120 High Street North Sydney NSW 2060 Australia T: +61 2 9427 8100 F: +61 2 9427 8200

NELSON

6/A Cambridge Street Richmond, Nelson 7020 New Zealand T: +64 274 898 628

DARWIN

Unit 5, 21 Parap Road Parap NT 0820 Australia T: +61 8 8998 0100 F: +61 8 9370 0101

NEWCASTLE

10 Kings Road New Lambton NSW 2305 Australia T: +61 2 4037 3200 F: +61 2 4037 3201

TOWNSVILLE

12 Cannan Street South Townsville QLD 4810 Australia T: +61 7 4722 8000 F: +61 7 4722 8001

GOLD COAST

Level 2, 194 Varsity Parade Varsity Lakes QLD 4227 Australia M: +61 438 763 516

NEWCASTLE CBD

Suite 2B, 125 Bull Street Newcastle West NSW 2302 Australia T: +61 2 4940 0442

WOLLONGONG

Level 1, The Central Building UoW Innovation Campus North Wollongong NSW 2500 Australia T: +61 2 4249 1000

