

PORT AUTHORITY OF NSW HERITAGE INVENTORY

State Heritage Inventory

Item Name: Western Channe	-1.1.:			Study Number: 4920048					
	Item Name: Western Channel Lighthouse								
Location: Southwest End Western Channel, Sydney Harbour									
Address: Southwest End We	Address: Southwest End Western Channel			DUAP Region:					
Suburb / Nearest Town: Sou	Historic Region: Sydney								
Channel, Sydney Harbour									
Local Govt Area: Waterway	Parish:								
State: NSW		County: Cumberland							
Other/Former Names: Western Channel Pile Beacon; Western Wedding Cake; Georges Head Pile Light; Sow and Pigs Pile Light									
Area/Group/Complex: Category 2 Aid to Navigation Port Safety Operating Licence Group ID: 2 (SYD-011)									
Aboriginal Area:									
Curtilage/Boundary:									
Item Type: Built	Item Type: Built Group: Maritime			: Lighthouse Tower					
Owner: Port Authority of New South Wales									
Current Use: Aids to navigati	ion under the Port Safety	Operating Licence							
Former Uses:									
Assessed Significance: State	Endorsed Significance:								
Statement of Significance: Representative of a group of Lighthouse Towers that together comprise the core of the navigational system for Sydney Harbour. It has significance as part of the group. A visually prominent manmade feature defining the shipping channel and thus forming an important part of the working harbour.									
Historical Notes or Provenar	nce:								
The Western Channel Lighthouse is situated on the western side of the rocky reef known as the Sow and Pigs; a dangerous area of Sydney Harbour since the early days of the colony. The August 1834 wreck of the 'Edward Lombe' barque was one of the worst maritime disasters in Sydney's waters at the time, and prompted the commissioning of a lightship, known as 'Rose', in 1836 (image 5). The Rose marked the rocks of the Sow and Pigs as a guide to navigation and was replaced in 1856 by the cutter, HMS Bramble. HMS Bramble was then replaced in 1877 by another lightship, also known as Bramble, and then in 1912 by acetylene gas light buoys.									
In March 1924 it was reported a lighthouse was being constructed 'similar in character to what is known as the pile lighthouse in the eastern channel. This lighthouse will be painted white, and will show at night, at a height of 31 ft, a red fixed light.'									
Themes:	National Theme:	State Theme:		Local Theme:					
3	3. Economy	Transport		(none)					



Designer:		
Maker / Builder:		
Year Started: 1924	Year Completed: 1924	Circa: No

Physical Description: A white concrete tower on timber piles with copper dome. It is situated at the west end of the Sow and Pigs Shoal. The current tower replaced the previous 1947 tower after its collapse due to structural issues in 2006. The new concrete tower and deck is supported by steel piles and a concrete slab base, with the base clad in an octagonal skirt of white pickets to prevent access under the structure. The new lighthouse (constructed 2008) has reused the lantern house of the previous structure, with its copper dome and ball finial reconstructed to bring it back to a condition comparable to its original construction.

The power source for the structure utilises solar panels fixed to the upper platform of the lighthouse. The structure also has an approximately 10m high anemometer and mast attached to the lower platform.

This light and the similar Eastern Channel Lighthouse (SYD-010) are colloquially called Sydney Harbour's Wedding Cakes.

Physical Condition: The existing tower is in generally good condition.

Modification Dates: This tower appears to have been planned as far back as 1909. See Engineer -in-Chief's report attached to the SHT Commissioners tenth report. Year ending June 1910. Which states that

"Instructions were received on 20th October last to make arrangements for the following additions and alterations in connection with the lighting of the Port:-...To place a buoy with an occulting red light in the Western Channel west of the Pile Light..."

- 1924 Original tower built
- 1947 Tower relocated. Light converted from fixed to occulting light in March.
- 1984 Relocation of Western Channel Lighthouse
- 1988 Major structural damage presumed to be caused by colliding vessel identified in lighthouse
- 1990 Gas was replaced by solar power
- 1992 Superstructure removed, repaired, levelled and repositioned
- 1997 Copper guttering replaced
- 2006 Western Channel Lighthouse collapsed 12 December 2006

2008 – Reconstruction of the Western Channel Lighthouse utilising the repaired and restored lantern house enclosure, placed above a new tower and superstructure, replicating the appearance of the previous lighthouse.

Recommended Management: Retain in situ and conserve

Preparation of a Heritage Assessment of Port Authority of NSW Sydney Harbour Aids to Navigation in order to confirm relevance of group listing, assessed State significance and applicability of individual items.

Preparation of a Maintenance and Conservation Works Schedule to ensure acceptable condition and assist in long-term conservation.

Management: Statutory Instrument

Port Authority of NSW PAGE 2 OF 14



Further Comments: Port Authority of New South Wales aid to navigation under the Port Safety Operating Licence. Criteria a) Of historical significance for its importance in marking the dangerous Sow and Pigs Shoal. Further, significant as part of a collective group of Lighthouse Towers in Sydney Harbour. Of historical significance for its association with navigation aids employed during the 19th and early 20th century and still in use Criteria b) Criteria c) A visually prominent man-made feature defining the shipping channel and thus forming an important part of the working harbour. Criteria d) Criteria e) Criteria f) Criteria g) Representative of group of Lighthouse Towers and beacons that together form the core of the navigational system of Sydney Harbour that enables it to operate as a world class port. Of State significance as part of the group. Integrity / Intactness: Title: References: Author: Year: Sydney Harbour Trust Commissioners Report 1910 Bayldon, F.J. 'History of the Pilotage Service' in RAHSJ Vol22 1936 2003 Ibbotson, J. Lighthouses of Australia- A visitors Guide. MSB Sailing Directions 1983 'Alteration to Lights', The Sydney Morning Herald, page 15/03/1924 20, http://nla.gov.au/nla.news-article16107168 Studies: Author: Title: Number: Year: Heritage Group, Dept of NSW Marine Ministerial Holding 4920048 1998 Public Works Corporation, Heritage and Conservation Register 2004 Susan McIntyre-Sydney Ports Corporation Heritage and 4560005 Tamwoy Heritage Conservation Register Consultants 1990 Anglin Associates Sydney Harbour Maritime Services Board 3002 Heritage and Conservation Register Plan Number: Parcels: Parcel Code: Lot Number: Section: Plan Code: Latitude: -33.840469 Longitude: 151.264284 Listings: Name: Title: Number: Date: Western Channel Heritage Act -4560005 1/07/2004 S.170 NSW State Lighthouse agency heritage register

Port Authority of NSW PAGE 3 OF 14



State Environmental Planning Policy (Biodiversity and Conservation) 2021		Navigatio tower—w channel (Head)	estern	130			
	Within a National Trust conservation area		Sydney Harbour Landscape Conservation Area				24/01/1983
Data Entry: Date First Ente 19/06/2004		red:	Date Upd 18/01/20				

Port Authority of NSW PAGE 4 0F 14





Caption: Western Channel Lighthouse (Prior to 2006 collapse)

Copyright: Port Authority of New South Wales

Image By: Susan McIntyre-Tamwoy Heritage Consultants

Image Date:

Image File: 4560005b1.jpg

Port Authority of NSW PAGE 5 OF 14







Caption: Western Channel Lighthouse

Copyright: Port Authority New South Wales

Image By: Zach Nix - NBRS

Image Date: 11.10.2022

Image File: 4560005b2.jpg

Port Authority of NSW PAGE 6 0F 14







Caption: Western Channel Lighthouse – lower platform and base closeup

Copyright: Port Authority New South Wales

Image By: Zach Nix - NBRS

Image Date: 11.10.2022

Image File: 4560005b3.jpg

Port Authority of NSW PAGE 7 0F 14







Caption: Western Channel Lighthouse – upper platform and dome closeup

Copyright: Port Authority New South Wales

Image By: Zach Nix – NBRS


Image Date: 11.10.2022

Image File: 4560005b4.jpg

Port Authority of NSW PAGE 8 OF 14



Image: 5



Caption: Georges Head [sic, Western Channel Light], precast top being placed on pile foundation

Copyright: Out of copyright, courtesy of State Library of New South Wales, Government Printing Office 1 - 20687


Image By: NSW Government Printing Office

Image Date: 27/03/1924

Image File: 4560005b5.jpg

Port Authority of NSW PAGE 9 OF 14





Caption: Western Channel navigation lighthouse 'wedding cake'

Copyright: Out of copyright, courtesy of City of Sydney Archives, Graeme Andrews Working Harbour' Collection: Maritime Services Board, [A-00086919]

Image By: unknown

Image Date: undated

Image File: 4560005b5.jpg

Port Authority of NSW PAGE 10 OF 14





Caption: Western channel mark (Wedding cake) rebuild

Copyright: Creative Commons Attribution (CC BY) license, courtesy of City of Sydney Archives, Graeme Andrews Working Harbour' Collection, [A-00078169]

Image By: Graeme Andrews

Image Date: 1989

Image File: 4560005b6.jpg

Port Authority of NSW PAGE 11 0F 14





Caption: Repair work to 'wedding cake' western channel marker

Copyright: Creative Commons Attribution (CC BY) license, courtesy of City of Sydney Archives, Graeme Andrews Working Harbour' Collection, [A-00082833]

Image By: Graeme Andrews

Image Date: 1992

Image File: 4560005b6.jpg

Port Authority of NSW PAGE 12 0F 14





Caption: Repair work to 'wedding cake' western channel marker

Copyright: Creative Commons Attribution (CC BY) license, courtesy of City of Sydney Archives, Graeme Andrews Working Harbour' Collection, [A-00082832]


Image By: Graeme Andrews

Image Date: 1992

Image File: 4560005b6.jpg

Port Authority of NSW PAGE 13 0F 14





Caption: 'Wedding cake' light, western channel, Sydney

Copyright: Creative Commons Attribution (CC BY) license, courtesy of City of Sydney Archives, Graeme Andrews Working Harbour' Collection, [A-00077782]

Image By: Graeme Andrews

Image Date: 1992

Image File: 4560005b6.jpg

Port Authority of NSW PAGE 14 0F 14